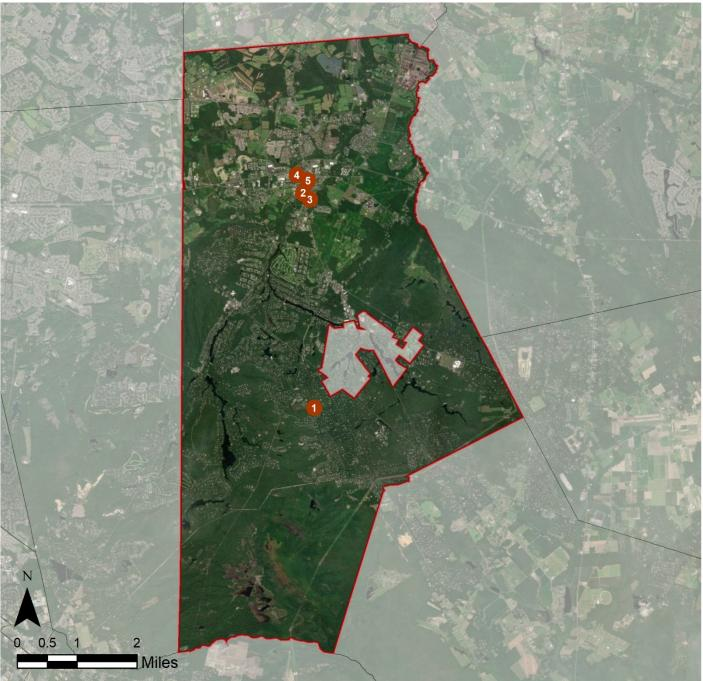
#### MEDFORD CITY: GREEN INFRASTRUCTURE SITES



#### SITES WITHIN THE HAYNES CREEK SUBWATERSHED

1. Bob Meyer Memorial Park

SITES WITHIN THE RANCOCAS CREEK SOUTH WEST BRANCH SUBWATERSHED

- 2. Chabad in Medford
- 3. Pinelands Branch Library
- 4. St. Mary of the Lakes School
- 5. Township of Medford Municipal Center

#### **Bob Meyer Memorial Park**



Subwatershed:	Haynes Creek
Site Area:	551,175 sq. ft.
Address:	640 Gravelly Hollow Roa Medford, NJ 08055
Block and Lot:	Block 6405.01, Lot 18



A rain garden can be installed in the low area east of the parking lot to capture, treat, and infiltrate the stormwater runoff from the parking area. Benefits include the filtering of the stormwater, providing a habitat to local wildlife, and creating an aesthetically pleasing educational park element. A preliminary soil assessment suggests that the soils have suitable drainage characteristics for green infrastructure.

Impervio	ous Cover		sting Loads f vious Cover		Runoff Volume from Impervious Cover (Mgal)		
%	sq. ft.	ТР	TN	TSS	For the 1.25" Water Quality Storm	For an Annual Rainfall of 44"	
21	117,295	5.7	59.2	538.5	0.091	3.22	

<b>Recommended Green</b> <b>Infrastructure Practices</b>	Recharge Potential (Mgal/yr)	TSS Removal Potential (lbs/yr)	Maximum Volume Reduction Potential (gal/storm)	Peak Discharge Reduction Potential (cu. ft./second)	Estimated Size (sq. ft.)	Estimated Cost
Bioretention system	0.041	7	3,060	0.11	395	\$1,975





Bob Meyer Memorial Park

- bioretention system
- drainage area
- **[]** property line
- 2015 Aerial: NJOIT, OGIS



#### **Chabad in Medford**



Subwatershed:	Rancocas Creek Southwest Branch
Site Area:	58,280 sq. ft.
Address:	74 South Main Street Medford, NJ 08055
Block and Lot:	Block 1705, Lots 8 & 9



A rain garden can be installed in the turfgrass area south of the driveway to capture runoff from the pavement and allow it to infiltrate. The bioretention system will also provide a habitat for the local wildlife. A preliminary soil assessment suggests that the soils have suitable drainage characteristics for green infrastructure.

Impervio	ous Cover		sting Loads f vious Cover		Runoff Volume from Impervious Cover (Mgal)		
%	sq. ft.	ТР	TN	TSS	For the 1.25" Water Quality Storm	For an Annual Rainfall of 44"	
45	26,200	1.3	13.2	120.3	0.020	0.72	

<b>Recommended Green</b> <b>Infrastructure Practices</b>	Recharge Potential (Mgal/yr)	TSS Removal Potential (lbs/yr)	Maximum Volume Reduction Potential (gal/storm)	Peak Discharge Reduction Potential (cu. ft./second)	Estimated Size (sq. ft.)	Estimated Cost
Bioretention system	0.024	4	1,830	0.07	235	\$1,175





#### Chabad in Medford

- bioretention system
- drainage area
- **[]** property line
- 2015 Aerial: NJOIT, OGIS



#### **Pinelands Branch Library**




Subwatershed:	Rancocas Creek South West Branch
Site Area:	17,370 sq. ft.
Address:	39 Allen Avenue Medford, NJ 08055
Block and Lot:	Block 1705, Lots 6 & 7



A rain garden can be installed in the turfgrass area located at the northwest corner of the library by allowing the disconnected downspout to flow into the garden to capture rooftop runoff. The runoff would be filtered naturally as it permeates the ground through the rain garden. A preliminary soil assessment suggests that more soil testing would be required before determining the soil's suitability for green infrastructure.

Impervio	Impervious Cover		sting Loads f vious Cover		Runoff Volume from Impervious Cover (Mgal)		
%	sq. ft.	ТР	TN	TSS	For the 1.25" Water Quality Storm For an Annual Rainfal		
59	10,270	0.5	5.2	47.2	0.008	0.28	

<b>Recommended Green</b> <b>Infrastructure Practices</b>	Recharge Potential (Mgal/yr)	TSS Removal Potential (lbs/yr)	Maximum Volume Reduction Potential (gal/storm)	Peak Discharge Reduction Potential (cu. ft./second)	Estimated Size (sq. ft.)	Estimated Cost
Bioretention system	0.017	3	1,290	0.05	165	\$825





#### **Pinelands Branch Library**

- bioretention system
- drainage area
- [] property line
  - 2015 Aerial: NJOIT, OGIS



### St. Mary of the Lakes School



Subwatershed:	Rancocas Creek Southwest Branch
Site Area:	510,260 sq. ft.
Address:	196 NJ-70 Medford, NJ 08055
Block and Lot:	Block 1201, Lot 1.01



Rain gardens can be installed alongside the school at the northwest corner, northeast corner, and southwest corner of the building to capture stormwater runoff from the roof. A portion of the western parking lot can be replaced with pervious pavement to allow stormwater to infiltrate into the ground. A preliminary soil assessment suggests that more soil testing would be required before determining the soil's suitability for green infrastructure.

Impervio	ous Cover		sting Loads f vious Cover		Runoff Volume from Impervious Cover (Mgal)		
%	sq. ft.	ТР	TN	TSS	For the 1.25" Water Quality StormFor an Annual Rainfall		
51	261,125	12.6	131.9	1,198.9	0.203	7.16	

<b>Recommended Green</b> <b>Infrastructure Practices</b>	Recharge Potential (Mgal/yr)	TSS Removal Potential (lbs/yr)	Maximum Volume Reduction Potential (gal/storm)	Peak Discharge Reduction Potential (cu. ft./second)	Estimated Size (sq. ft.)	Estimated Cost
Bioretention systems	0.143	24	10,680	0.40	1,375	\$6,875
Pervious pavement	0.473	79	35,370	1.30	3,240	\$81,000





# St. Mary of the Lakes School

- bioretention system
- pervious pavement
- drainage area
- **[]** property line
  - 2015 Aerial: NJOIT, OGIS

100'

#### **Township of Medford Municipal Center**




Subwatershed:	Rancocas Creek Southwest Branch
Site Area:	22,660 sq. ft.
Address:	17 North Main Street Medford, NJ 08055
Block and Lot:	Block 1801 , Lot 4



A downspout planter box can be installed near the west entrance of the building to capture the stormwater from the downspout. A rain garden can be installed in the turfgrass area by the walkway to the east of the building to capture, treat, and infiltrate the stormwater runoff from the nearby parking lot.

Impervious CoverExisting Loads from Impervious Cover (lbs/y)					Runoff Volume from Impervious Cover (Mgal)					
%	sq. ft.	ТР	TN	TSS	For the 1.25" Water Quality Storm	For an Annual Rainfall of 44"				
77	17,470	0.8	8.8	80.2	0.014	0.48				

Recommended Green Infrastructure Practices	Recharge Potential (Mgal/yr)	TSS Removal Potential (lbs/yr)	Maximum Volume Reduction Potential (gal/storm)	Peak Discharge Reduction Potential (cu. ft./second)	Estimated Size (sq. ft.)	Estimated Cost	
Bioretention system	0.033	6	2,470	0.09	315	\$1,575	
Planter box	n/a	1	n/a	n/a	1 box	\$1,000	





#### Township of Medford Municipal Center

- bioretention system
- planter box
- drainage area
- **[]** property line
  - 2015 Aerial: NJOIT, OGIS



							I.C.	I.C.	Existing A	Existing Annual Loads (Commercial)		Runoff Volumes from I.C.		Runoff Volumes from I.C. Water Quality Storm	
	Subwatershed/Site Name/Total Site Info/GI Practice	Area	Area	Block	Lot	I.C.	Area	Area	TP	TN	TSS	(1.25" over 2-hours)	Annual	(1.25" over 2-hours)	Annual
		(ac)	(SF)			%	(ac)	(SF)	(lb/yr)	(lb/yr)	(lb/yr)	(cu.ft.)	(cu.ft.)	(Mgal)	(Mgal)
	Haynes Creek Sites	12.65	551,175				2.69	117,295	5.7	59.2	538.5	12,218	430,082	0.091	3.22
1	Bob Meyer Memorial Park Total Site Info	12.65	551,175	6405.01	18	21.2809	2.69	117,295	5.7	59.2	538.5	12,218	430,082	0.091	3.22
	Rancocas Creek Southwest Branch Sites	13.97	608,570				7.23	315,065	15.2	159.1	1446.6	32,819	1,155,238	0.245	8.64
2	Chabad in Medford Total Site Info	1.34	58,280	1705	8 & 9	44.9554	0.60	26,200	1.3	13.2	120.3	2,729	96,067	0.020	0.72
3	Pinelands Branch Library Total Site Info	0.40	17,370	1705	6&7	59.1249	0.24	10,270	0.5	5.2	47.2	1,070	37,657	0.008	0.28
4	St. Mary of the Lakes School Total Site Info	11.71	510,260	1201	1.01	51.1749	5.99	261,125	12.6	131.9	1198.9	27,201	957,458	0.203	7.16
5	Township of Medford Municipal Center Total Site Info	0.52	22,660	1801	4	77.0962	0.40	17,470	0.8	8.8	80.2	1,820	64,057	0.014	0.48

		Potential Mar	nagement Area			Max Volume	Peak Discharge					
					TSS Removal	Reduction	Reduction	Size of	Unit		Total	I.C.
	Subwatershed/Site Name/Total Site Info/GI Practice	Area	Area	Potential	Potential	Potential	Potential	BMP	Cost	Unit	Cost	Treated
		(SF)	(ac)	(Mgal/yr)	(lbs/yr)	(gal/storm)	(cfs)		(\$/unit)		(\$)	%
	Haynes Creek Sites	1,570	0.04	0.041	7	3,060	0.11				\$1,975	1%
						,						
1	Bob Meyer Memorial Park											
	Bioretention system	1,570	0.04	0.041	7	3,060	0.11	395	\$5	SF	\$1,975	1%
	Total Site Info	1,570	0.04	0.041	7	3,060	0.11				\$1,975	1%
	<b>Rancocas Creek Southwest Branch Sites</b>	26,685	0.61	0.690	116	51,640	1.91				\$92,450	8%
2	Chabad in Medford											
	Bioretention system	935	0.02	0.024	4	1,830	0.07	235	\$5	SF	\$1,175	4%
	Total Site Info	935	0.02	0.024	4	1,830	0.07				\$1,175	4%
3	Pinelands Branch Library											
	Bioretention system	660	0.02	0.017	3	1,290	0.05	165	\$5	SF	\$825	6%
	Total Site Info	660	0.02	0.017	3	1,290	0.05				\$825	6%
4	St. Mary of the Lakes School											
	Bioretention systems	5,480	0.13	0.143	24	10,680	0.40	1,375	\$5	SF	\$6,875	2%
	Pervious pavement	18,145	0.42	0.473	79	35,370	1.30	3,240	\$25	SF	\$81,000	7%
	Total Site Info	23,625	0.54	0.616	103	46,050	1.70	·			\$87,875	9%
5	Township of Medford Municipal Center											
	Bioretention system	1,265	0.03	0.033	6	2,470	0.09	315	\$5	SF	\$1,575	7%
	Planter box	200	0.00	n/a	1	n/a	n/a	1	\$1,000	box	\$1,000	1%
	Total Site Info	1,465	0.03	0.033	6	2,470	0.09				\$2,575	8%